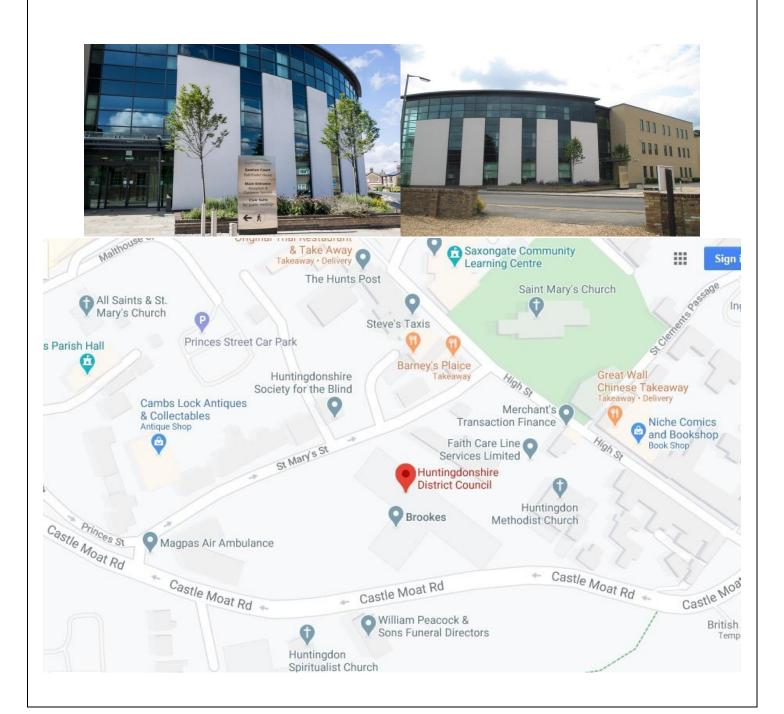


Floor 3, Pathfinder House St Mary's Street Huntingdon PE29 3TN

Website: www.lgsslaw.com

Tel: 01223 727927 Fax: 01223 717074





By Road - Directions from the A14



- 1. Head west on A14 for 1.7 miles
- 2. Continue onto A428 for 0.3 mi
- 3. Use any lane to take the slip road to Huntingdon Rd/A14 for 1.1 mi
- 4. Continue onto Huntingdon Rd/A14 for 3.7 mi
- 5. Take the exit
- 6. At the roundabout, take the 3rd exit
- 7. At the roundabout, take the 3rd exit
- 8. At the roundabout, take the 1st exit onto Huntingdon Rd/A1307
- 9. Continue to follow A1307
- 10.Use the left lane to take the A1198 slip road to Royston/Papworth/Huntingdon/Godmanchester
- 11. At the roundabout, take the 3rd exit onto Cambridge Rd/B1044
- 12. Continue to follow Cambridge Rd
- 13.At the roundabout, take the 2nd exit onto Post St/B1044
- 14. Continue to follow B1044
- 15.B1044 turns left and becomes Castle Moat Rd
- 16. Turn right onto St Mary's St
- 17. Destination will be on the right



Car Parking

LGSS Law Ltd does not have onsite car parking facilities, visitors can use one of the following car parking options available. The office is centrally located in Huntingdon Town Centre and is within walking distance of all the car parks listed.



Phone and Pay for Parking

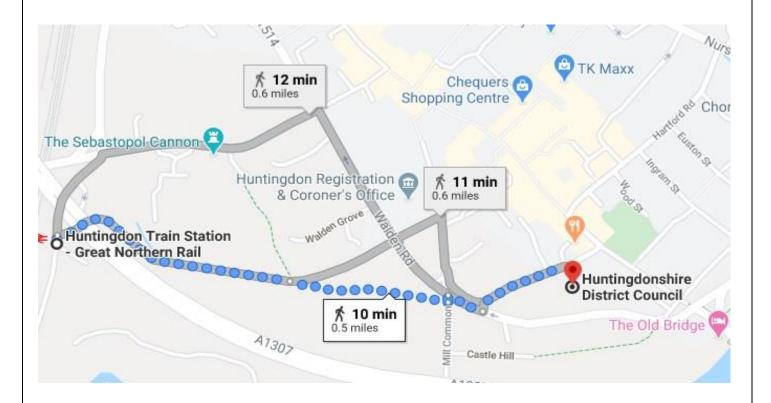
Motorists can now pay for parking sessions by their phone, SMS or Smartphone and receive text confirmation and reminders as well as extend parking sessions at the touch of a button. Huntingdonshire District Council has introduced 'Phone and Pay', a cashless parking system which has been rolled out initially across 12 of the districts long stay car parks.

Huntingdon Car Parks are; 1. Mill Common 2. Ingram Street 3. Great Northern Street 4. Riverside (Long Stay)

To use the new service, motorists can pre-register their vehicles online at www.phoneandpay.co.uk or by phone: 01480 270636. Text vehicle registration number to 07786 207708 and download the app by searching for "Phone and Pay parking".



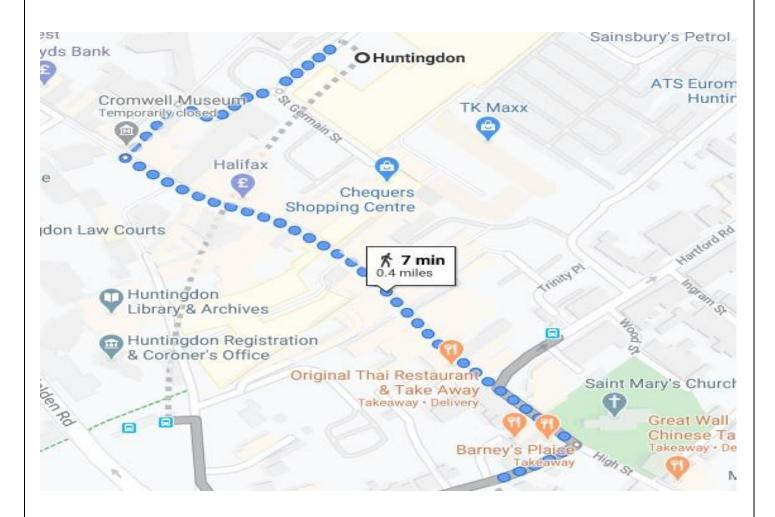
Walking from Huntingdon Train Station



- 1. Walk north for 39 ft
- 2. Turn right
- 3. Turn left onto Mill Common
- 4. Turn right onto Castle Moat Rd
- 5. Turn left onto St Mary's St
- 6. Destination will be on the right



Walking from Huntingdon Bus Station



- 1. Walk south-west on St Germain St
- 2. Turn right to stay on St Germain St
- 3. Turn left onto Grammar School Walk
- 4. Turn left onto High St
- 5. Turn right onto St Mary's St
- 6. Destination will be on the left